

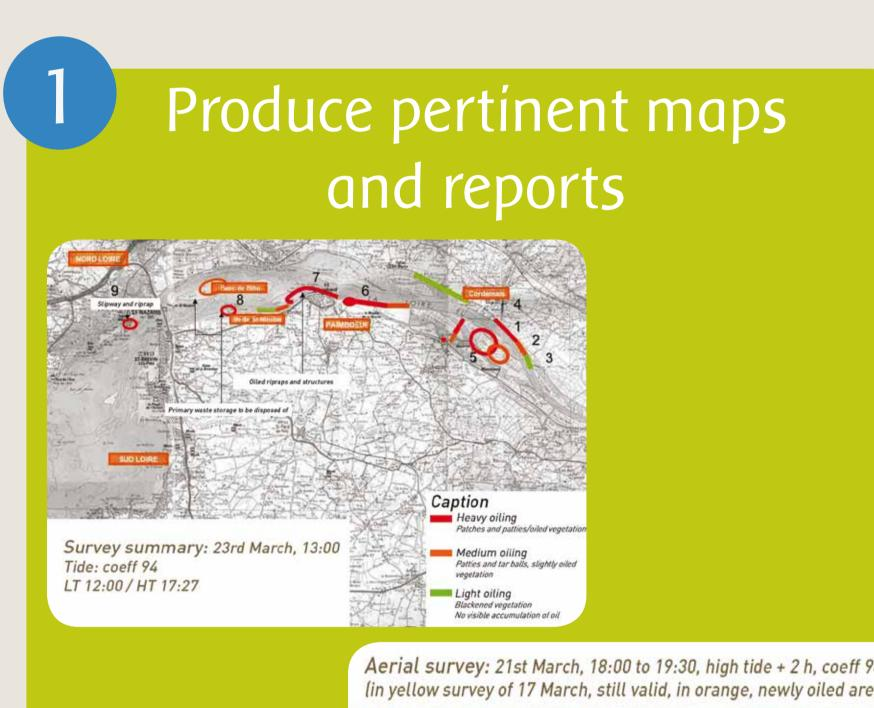
OILED SHORELINE ASSESSMENT

KEY OBJECTIVES OF THE SHORELINE ASSESSMENT PROCESS

To provide to the Command Centre and Authorities

- Rapid but exhaustive overview of shoreline oiling conditions
- Accurate, systematic, georeferenced information
- Comparable data, standardised method and common language

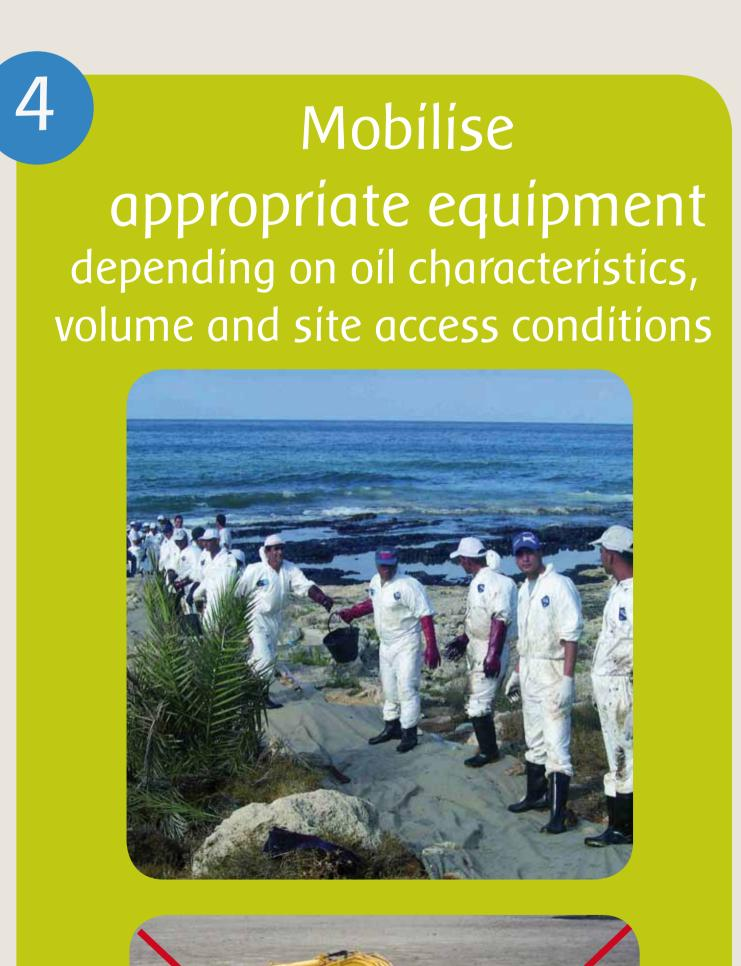
Command Centre needs accurate information to





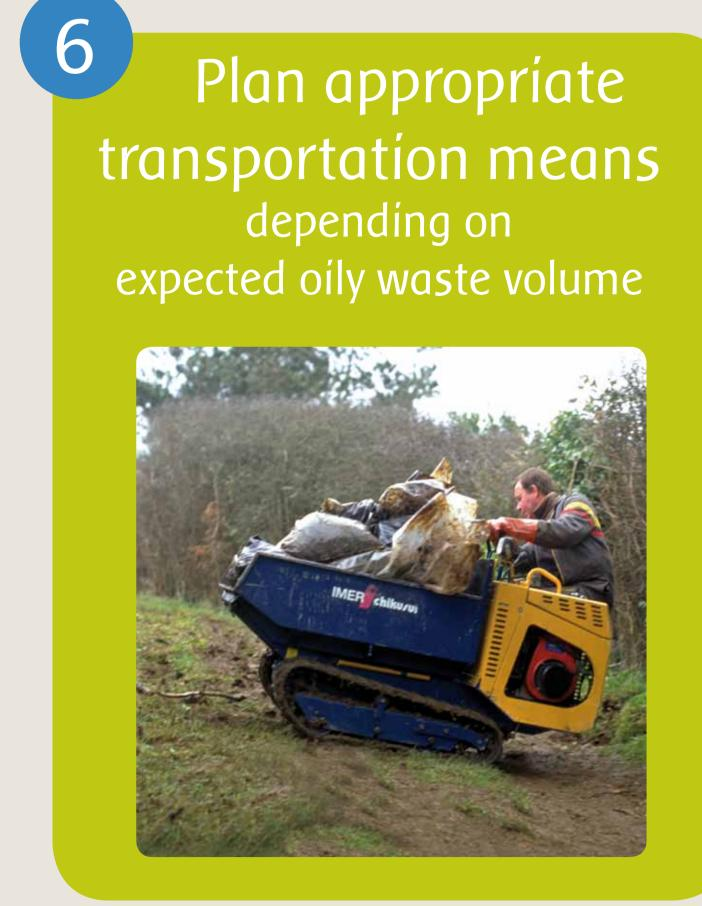
Decide on response priority depending on oil distribution, remobilisation risks, environment sensitivity and uses











FOLLOWING THE

ASSESSMENT FORM

You will use a

vocabulary!

You won't forget key information!

common











